Data recorded by Power Predictor

Mar 2013



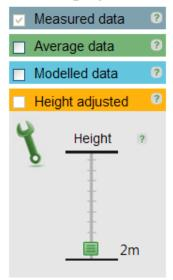
Wind Data

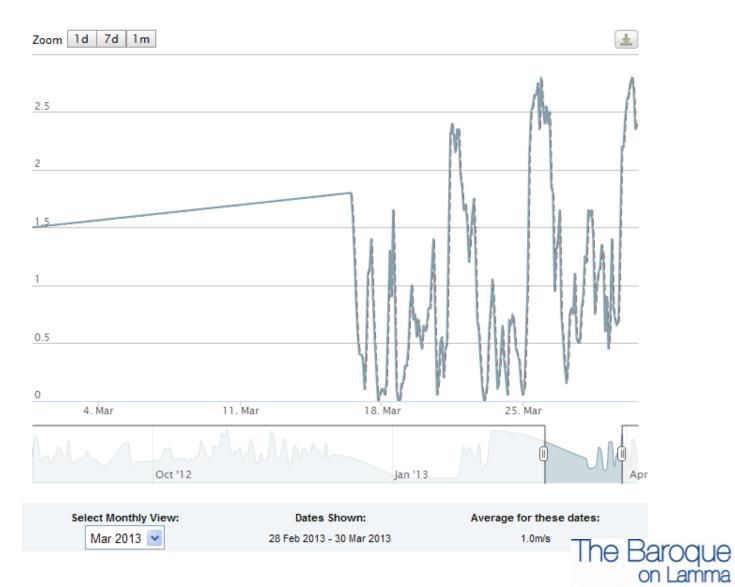
Take a look at your wind speed

Average speed (m/s)



See on graph






南丫島博寮港計劃

Wind Direction

What is the prevailing wind? How often does it change?

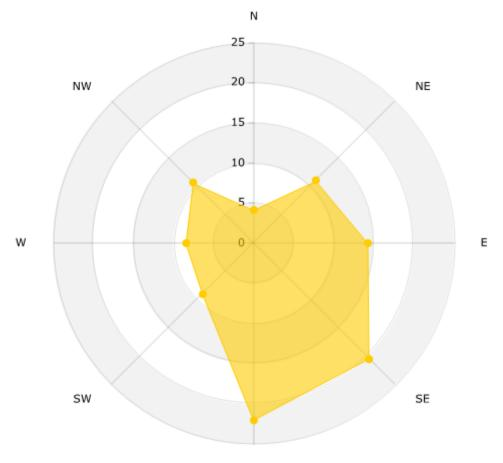
chart by amcharts.com

Prevailing direction



Directions

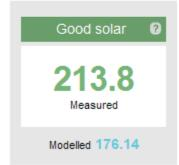
N	4.2%
NE	11.0%
E	14.3%
SE	20.4%
S	22.1%
SW	9.0%
W	8.4%
NW	10.6%



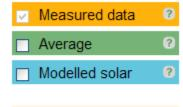
Solar Data

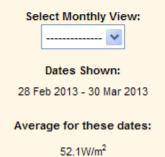
See how the solar irradiation varies

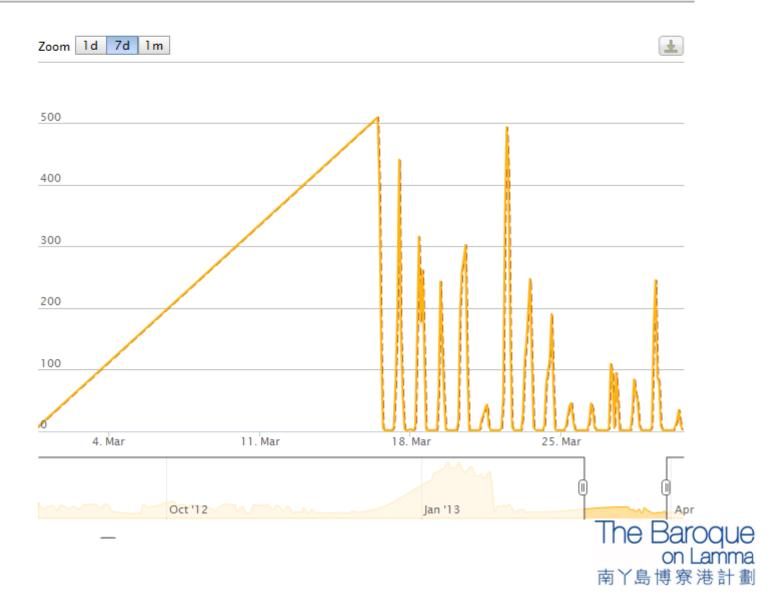
Average solar (W/m2)



See on graph







Please stay tuned for Apr's data! Thank you!!

